ST. TAMMANY PARISH COUNCIL

ORDINANCE

PROVIDED BY: LEGAL DEPARTMENT SECONDED BY: MR. BELLISARIO HE PARISH OF ST. TAMMANY, THE PARISH PRESIDENT, TO TO PARKWAY PIPELINE, LLC U CASTINE AND BAYOU CANE EA. (WARD 4, DISTRICT 7) To "Parkway") has requested permission to secure a part of the transportation of oil, crude petroleum gas, casinghead and natural gasoline and any other by described on the attached exhibit and as depicted as for the granting of the servitude, to be determined
HE PARISH OF ST. TAMMANY, THE PARISH PRESIDENT, TO E TO PARKWAY PIPELINE, LLC J CASTINE AND BAYOU CANE EA. (WARD 4, DISTRICT 7) To "Parkway") has requested permission to secure a contraction of the transportation of the purposes peline for the transportation of oil, crude petroleum agas, casinghead and natural gasoline and any other by described on the attached exhibit and as depicted
THE PARISH PRESIDENT, TO TO PARKWAY PIPELINE, LLC UCASTINE AND BAYOU CANE EA. (WARD 4, DISTRICT 7) The "Parkway" has requested permission to secure a parkway at the access (50' by 132' and 25' by 176') for the purposes peline for the transportation of oil, crude petroleum gas, casinghead and natural gasoline and any other by described on the attached exhibit and as depicted
THE PARISH PRESIDENT, TO TO PARKWAY PIPELINE, LLC UCASTINE AND BAYOU CANE EA. (WARD 4, DISTRICT 7) The "Parkway" has requested permission to secure a parkway at the access (50' by 132' and 25' by 176') for the purposes peline for the transportation of oil, crude petroleum gas, casinghead and natural gasoline and any other by described on the attached exhibit and as depicted
76') along with a temporary construction servitude faces (50' by 132' and 25' by 176') for the purposes peline for the transportation of oil, crude petroleum gas, casinghead and natural gasoline and any other y described on the attached exhibit and as depicted
e for the granting of the servitude, to be determined
ORDAINS: to authorize the Parish of St. Tammany, cuments necessary to effectuate the granting of the
in conflict herewith are hereby repealed.
ance shall be held to be invalid, such invalidity shall n effect without the invalid provision and to this end to be severable.
ne effective fifteen (15) days after adoption.
SECONDED BY:
MITTED TO A VOTE AND RESULTED IN THE

THIS ORDINANCE WAS DECLARED DULY ADOPTED AT A REGULAR MEETING OF THE

PARISH COUNCIL ON THE $\frac{4}{}$ DAY OF $\underline{\text{OCTOBER}}$, $\underline{2012}$; AND BECOMES ORDINANCE COUNCIL SERIES NO ______.

	MARTIN W. GOULD, JR., COUNCIL CHAIRMAN
ATTEST:	
THERESA L. FORD, COUNCIL CLERK	
	PATRICIA P. BRISTER, PARISH PRESIDENT
Published Introduction: $\underline{AUGUST\ 30}$, $\underline{2012}$	
Published Adoption:, <u>2012</u>	
Delivered to Parish President:, 2012	<u>2</u> at
Returned to Council Clerk:, 2012	at

DESCRIPTION OF PROPOSED PERMANENT SERVITUDE ACROSS TRACTS ST. TAMIMANY LOCATED IN SECTIONS 37, 43, 47, & 47, T8S-R12E LA-STA-009, 010, & 013 PROPERTY BELONGING TO PARISH OF ST. TAMMANY PARISH, LOUISIANA

Commencing at the intersection of the northern right of way of U.S. Highway 190 and the center line of a proposed ten foot permanent servitude having UTM 16 (NAD 83) coordinates of: X= 682,630.53 and Y= 11,028,942.21 indicated by the letter "A". Said point being the POINT.OF BEGINNING. Thence, N 59°39′10″ W, for a distance of 5.89 feet to the southwestern most corner of a proposed ten

foot permanent servitude;

Thence, N 62°17'20" E, for a distance of 1,819.94 feet to the northwestern corner of a proposed ten foot permanent servitude;

Thence, N 27°42'38" W, for a distance of 20.00 feet to the southwestern most corner of a proposed

forty foot permanent servitude;

Thence, N 62°17'22" E, for a distance of 57.59 feet to a point;

Thence, N 50°46'28" E, for a distance of 1,929.90 feet to a point;

Thence, N 54°28'27" E, for a distance of 990.31 feet to a point;

Thence, N 51°48′26" E, for a distance of 596.01 feet to a point;

Thence, N 47°06′58″ E, for a distance of 3,185.53 feet to the northwestern most corner of a proposed forty foot permanent servitude;

Thence, S 21°20'09" E, for a distance of 43.01 feet to the northeastern most corner of a proposed forty

foot permanent servitude;

Thence, S 47°06′58″ W, for a distance of 3,171.37 feet to a point;

Thence, S 51°48'26" W, for a distance of 598.58 feet to a point;

Thence, S 54°28'27" W, for a distance of 989.95 feet to a point;

Thence, S 62°17'21" W, for a distance of 61.63 feet to the southeastern most corner of a proposed forty Thence, S 50°46'28" W, for a distance of 1,932.64 feet to a point;

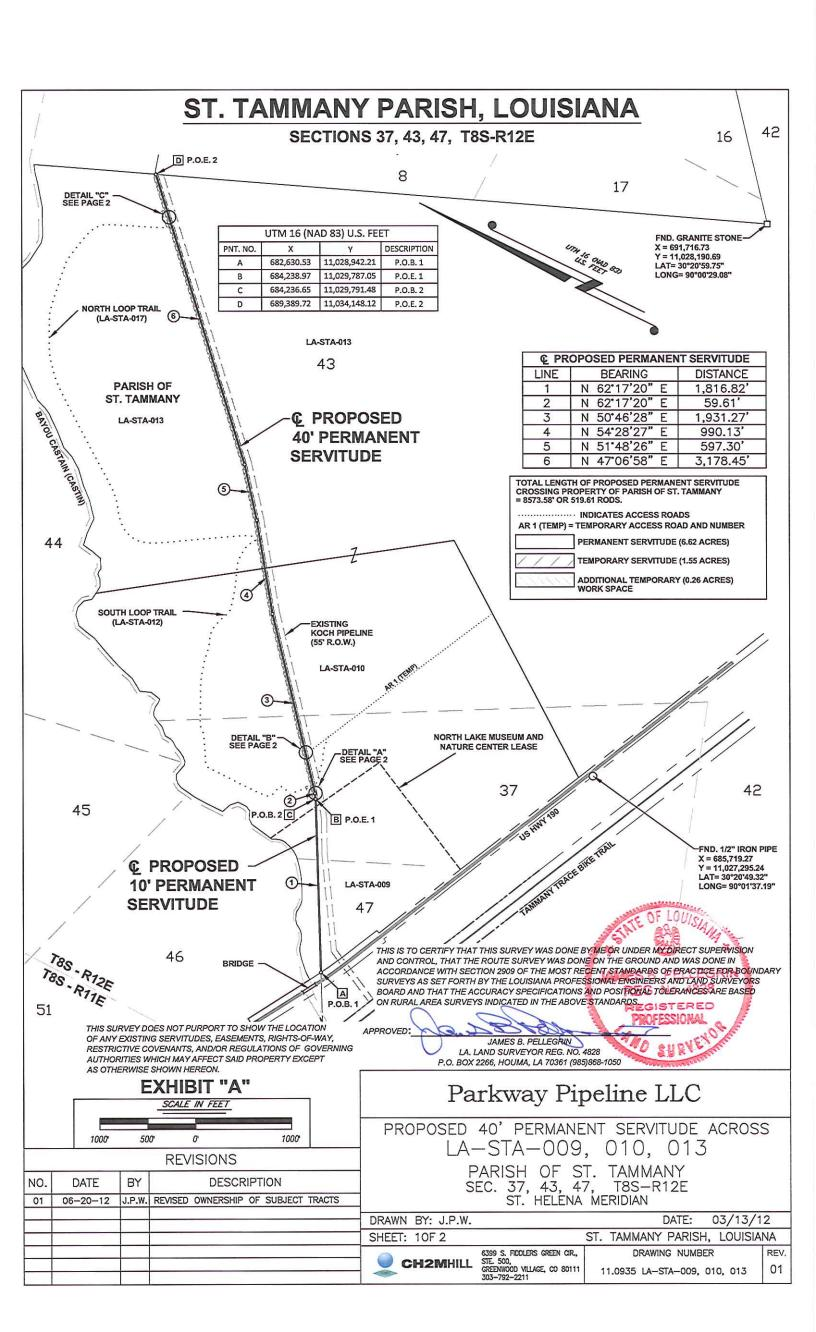
Thence, N 27°42'38" W, for a distance of 10.00 feet to the northeastern most corner of a proposed ten foot permanent servitude;

foot permanent servitude;

Thence, S 62°17′20″ W, for a distance of 1,813.70 feet to the southeastern most corner of a proposed ten foot permanent servitude;

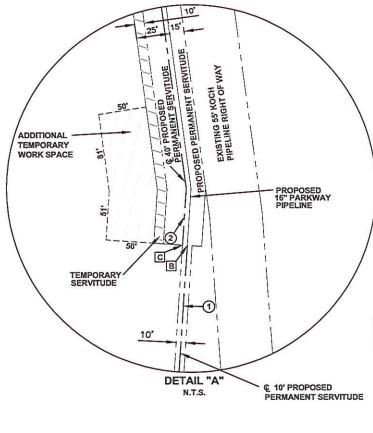
Thence, N 59°39'10" W, for a distance of 5.89 feet back to the POINT OF BEGINNING indicated by the

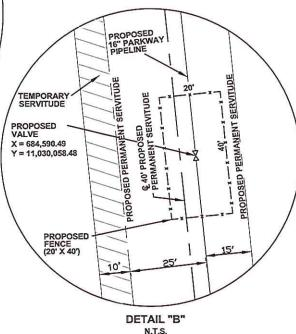
Said permanent servitude contains a total area of 6.62 acres and is more fully shown on a plat prepared by CH2MHILL entitled "PARKWAY PIPELINE LLC, PROPOSED 40' PERMANENT SERVITUDE ACROSS LA-STA-009, 010, 013 PARISH OF ST. TAMMANY, SEC. 37, 43, 47, T8S-R12E ST. HELENA MERIDIAN" and dated March 13, 2012.

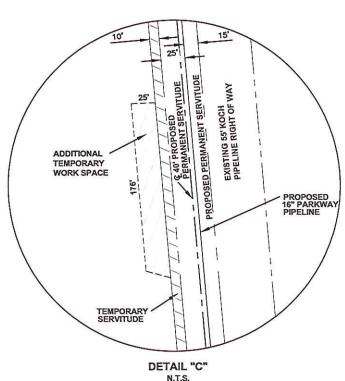


ST. TAMMANY PARISH, LOUISIANA

SECTIONS 37, 43, 47, T8S-R12E







INDICATES P.O.B. / P.O.E. (SEE PAGE 1)

1)- INDICATES LINE SEGMENT (SEE PAGE 1)

THIS IS TO CERTIFY THAT THIS SURVEY WAS DONE BY ME OR UNDER MY DIRECT SUPERVISION AND CONTROL, THAT THE ROUTE SURVEY WAS DONE ON THE GROUND AND WAS DONE IN ACCORDANCE WITH SECTION 2909 OF THE MOST RECENT STANDARDS OF PRACTICE FOR BOUNDARY SURVEYS AS SET FORTH BY THE LOUISIANA PROFESSIONAL ENGINEERS AND LAND SURVEYORS BOARD AND THAT THE ACCURACY SPECIFICATIONS AND POSITIONAL TOLERANCES ARE BASED ON RURAL AREA SURVEYS INDICATED IN THE ABOVE STANDARDS. PELLEGRIN

THIS SURVEY DOES NOT PURPORT TO SHOW THE LOCATION OF ANY EXISTING SERVITUDES, EASEMENTS, RIGHTS-OF-WAY, RESTRICTIVE COVENANTS, AND/OR REGULATIONS OF GOVERNING AUTHORITIES WHICH MAY AFFECT SAID PROPERTY EXCEPT AS OTHERWISE SHOWN HEREON

EXHIBIT "A"

REG. No. 4828 REGISTERED PROFESSIONAL JAMES B. PELLEGRIN

JAMES B. PELLEGRIN LA. LAND SURVEYOR REG. NO. 4828 P.O. BOX 2266, HOUMA, LA 70361 (985)868-1050

DESCRIPTION

REVISIONS

BY

APPROVED:

NO.

DATE

Parkway Pipeline LLC

PROPOSED 40' PERMANENT SERVITUDE ACROSS LA-STA-009, 010, 013

PARISH OF ST. TAMMANY

01	06-20-12	J.P.W.	REVISED OWNERSHIP OF SUBJECT TRACTS	ST. HELENA MERIDIAN				
				DRAWN BY: J.P.W.		DATE:	03/13/1	12
				SHEET: 2 OF 2		ST. TAMMANY PARISI	H, LOUISIA	NA
					6399 S. FIDDLERS GREEN CIR.,		ER	REV.
			CH2MHILL	STE. 500, GREENWOOD VILLAGE, CO 80111 303-792-2211	11.0935 LA-STA-009,	010, 013	01	

Ordinance Administrative Comment

ORDINANCE TO AUTHORIZE THE PARISH OF ST. TAMMANY, THROUGH THE OFFICE OF THE PARISH PRESIDENT, TO GRANT A UTILITY SERVITUDE TO PARKWAY PIPELINE, LLC IN AND THROUGH THE BAYOU CASTINE AND BAYOU CANE DRAINAGE MANAGEMENT AREA. (WARD 4, DISTRICT 7) (GROBY)

Parkway Pipeline, LLC has requested pipeline servitude for a portion of the Bayou Castine and Bayou Cane Drainage Management Area that will generally parallel the existing Koch pipeline servitude through the same property. Parkway Pipeline, LLC will pay fair market value based on a Parish-accepted appraised valuation.